









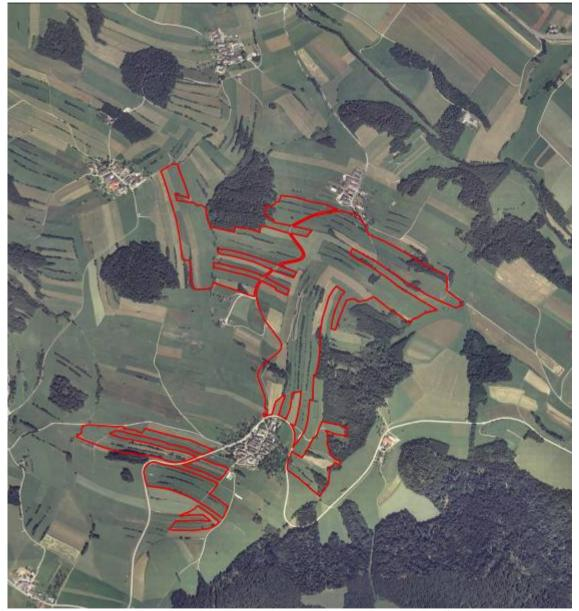
University of Natural Resources and Applied Sciences, Vienna Department of Landscape, Spatial and Infrastructure Sciences

ALPTER Austria Report

Arne Arnberger Renate Eder Christiane Brandenburg Uschi Dorau Thomas Meitz



Institute of Landscape Development, Recreation and Conservation Planning







Investigation Area

Ulrichsberg

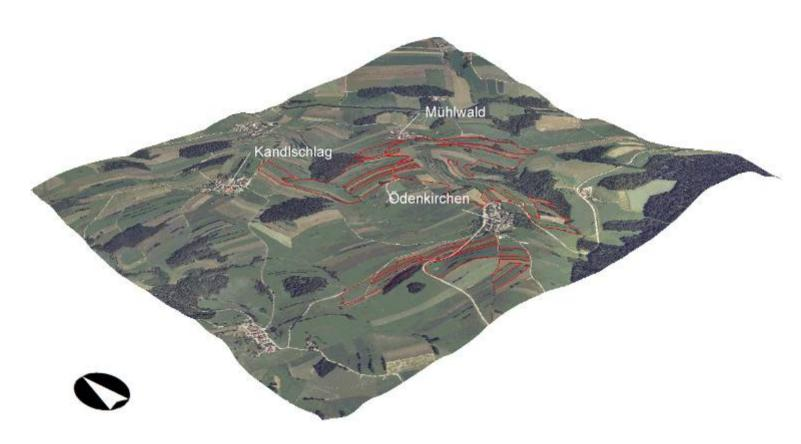
In Upper Austria

Investigation area -= Landscapeconservation area

(Hergestellt unter Verwendung von Daten des Bundesamtes für Eich- und Vermessungswesen, eigene Kartierungen)





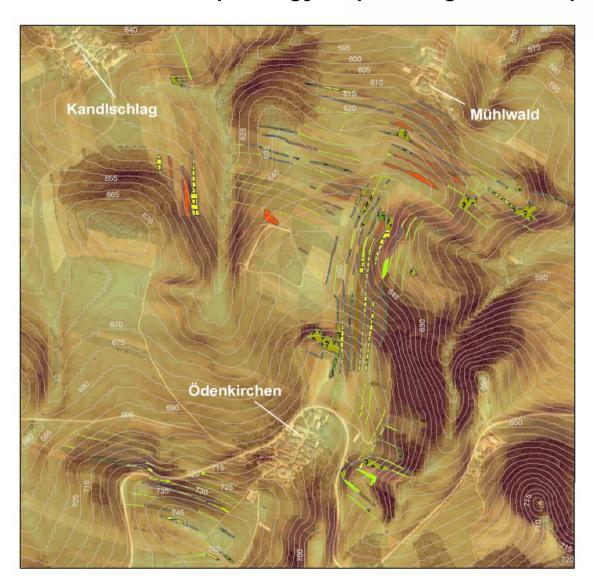


→ Included in the report

(Hergestellt unter Verwendung von Daten des Bundesamtes für Eich- und Vermessungswesen, eigene Kartierungen)







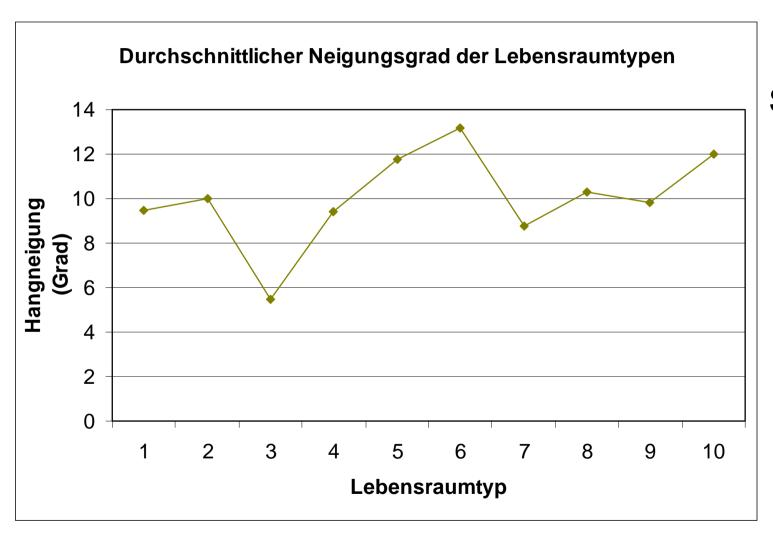
Slopes












Slopes







Solar irrigation

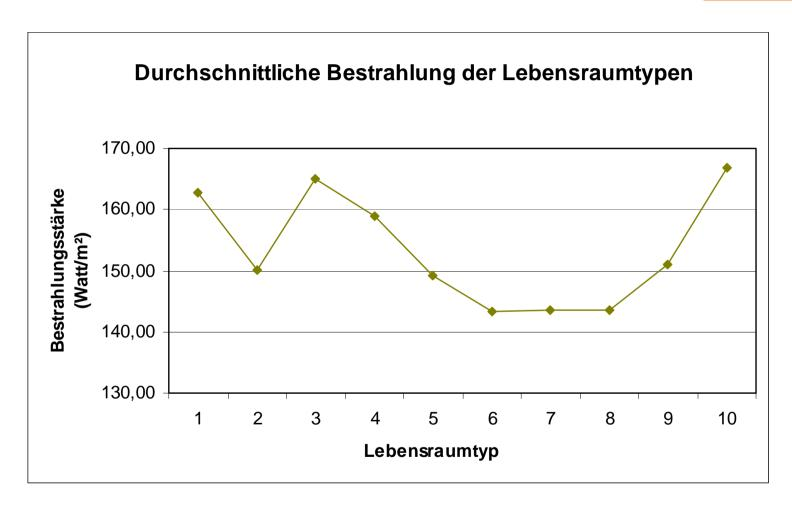




Hergestellt unter Verwendung von Daten des Bundesamtes für Eich- und Vermessungswesen









Past activities

Preparation of choice model (questionnaire, images)

Conducting the survey, data entry, first analyses

Some analyses of building development and other historical analyses

Analyses on morphology and terraced area

First analyses on the tourism situation in the region and border regions

Meeting with local stakeholders



Next steps (till spring meeting)

Finalising of monitoring of buildings and report on historical analyses (settlement development -structure, architecture; land use)

Finalising choice model and report; asking locals?

Report on fauna monitoring (butterflies)

Analysing expert interviews

Poster exhibition on Alpter in the community in winter

Strategies for next steps (tourism concept)

Workshop with local residents → basis for "recovery work"